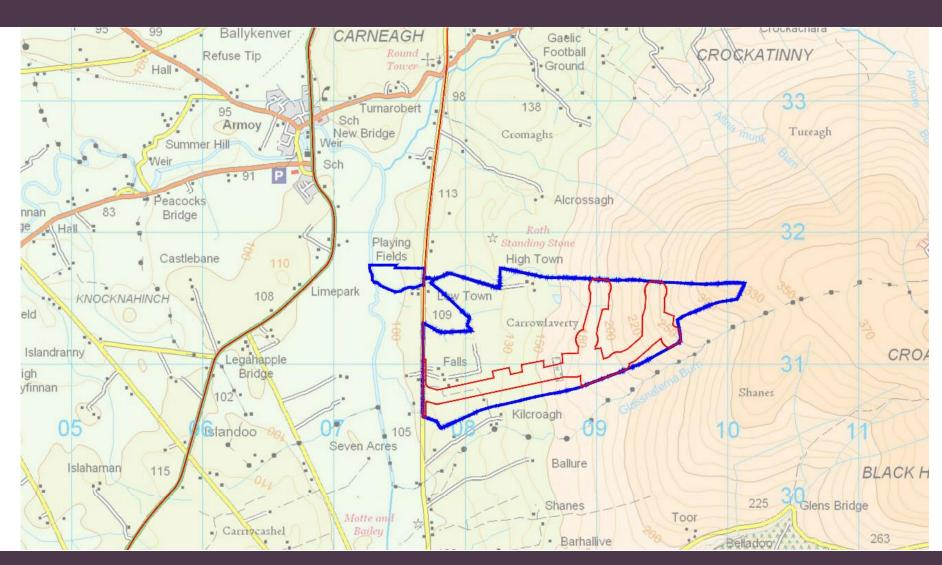
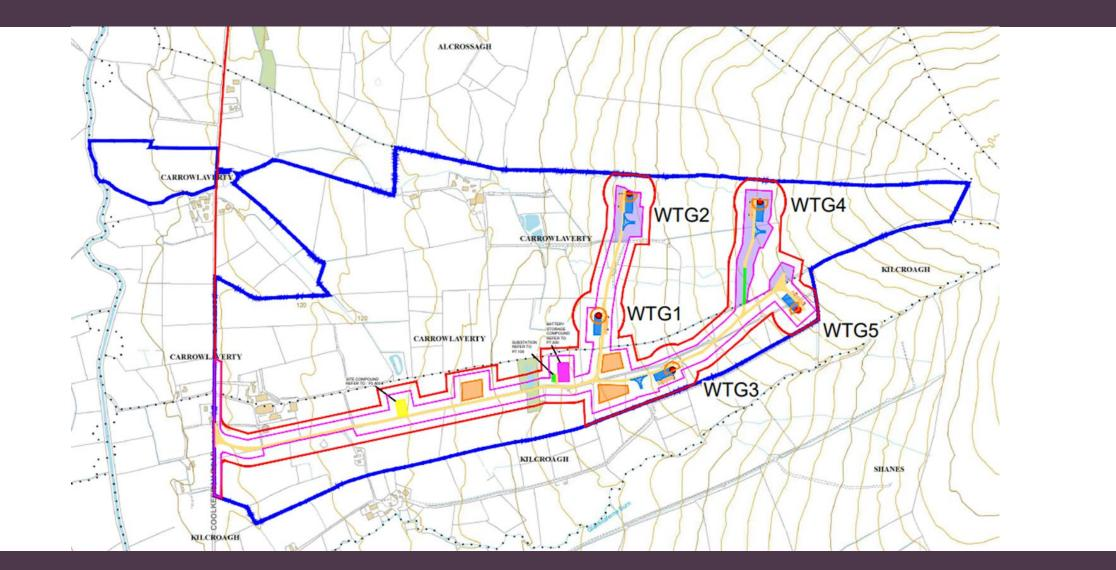


## LA01/2022/1567/F

Construction of a wind farm comprising 5no. wind turbines (maximum 150 metres to blade tip), an electrical substation / control building, battery energy storage (BES) area, construction compound, delivery route junction improvements at exit Off A26 Frosses Road / A44 Drones Road Roundabout onto the A44 Drones Road; A44 Hillside Road / Magheramore Road / B5 Lagge Road Junction; and B15 Coolkeeran Road, a new access onto the Coolkeeran Road and all associated ancillary works.

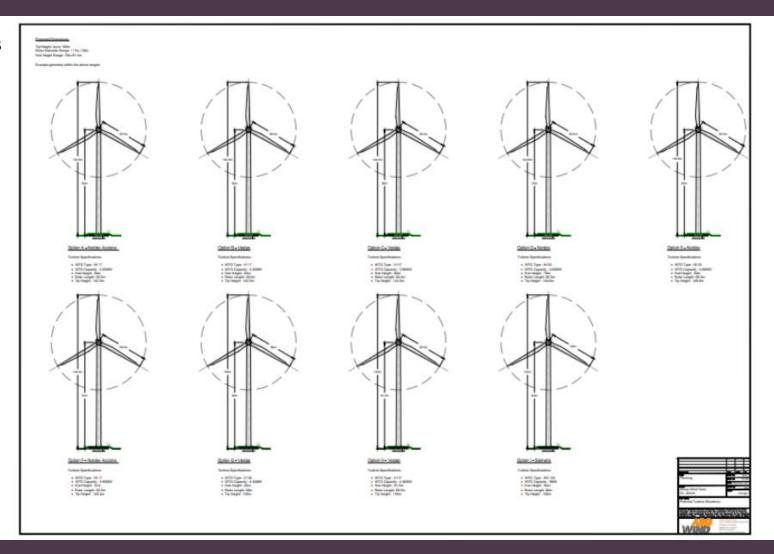






## **Proposed Turbine Models**

Tip height up to 150m Rotor Diameter Range: 117m-136m Hub Height Range: 78m-91m





Viewpoint 3 – Moyle Way





Viewpoint 8 – Junction of A44 and Bregagh Road, South of Armoy





Viewpoint 9 – Friary Road





Viewpoint 10 – Bregagh Road, South of the Dark Hedges





Viewpoint 12 – Lime Park Field and Armoy RFC, Armoy





Viewpoint 13 – Coolkeeran Road





Viewpoint 14 – Glenshesk Road, near Armoy Round Tower

